## Coal: opencast coal mining statistics 2007

The results of the Opencast Coal Survey for 2007 are now available.

Follow this link to view the archive of previous years.

Comprehensive statistics on opencast coal have, in the past, been collected and published by the Planning Officers' Society. This series ceased in 1999. The Office of the Deputy Prime Minister, the Welsh Assembly Government and the Scottish Executive agreed that it would be valuable for a summary of opencast coal statistics to be continued. The BGS has been asked to undertake this collation in collaboration with the Coal Authority and planning authorities with opencast coal resources in their areas. In addition to dissemination on www.mineralsUK.com, the information will be summarised in the annual United Kingdom Minerals Yearbook, also produced by BGS.

The survey has the support of the Planning Officers' Society, the Coal Authority and the Confederation of UK Coal Producers (CoalPro). The BGS would like to acknowledge the help of the Coal Authority and the relevant Mineral Planning Authorities in England, Scotland and Wales for their invaluable assistance in collecting the information for this survey. It will provide a vital input to monitoring Government policies for the development of the nation's shallow coal resources.

This annual survey covers individual Mineral Planning Authorities in England, Scotland and Wales. The following tables summarise the data (click links for data):

- Table 1. Great Britain: saleable opencast coal production in 2006–2007
- Table 2. Great Britain: permitted reserves of opencast coal remaining in sites in production at 31st December 2006 and 2007
- Table 3. Great Britain: permitted reserves of opencast coal in sites not yet in production at 31st December 2006 and 2007
- Table 4. Great Britain: applications for opencast coal which have been granted planning permission during 2007
- Table 5. Great Britain: applications for opencast coal which have been refused planning permission during 2007
- Table 6. Great Britain: details of opencast coal sites granted planning permission during 2007
- Table 7. Great Britain: details of opencast coal sites refused planning permission during 2007
- Table 8. Great Britain: opencast coal sites ceasing operations due to exhaustion of reserves during 2007
- Table 9. Great Britain: number of opencast coal sites ceasing operations due to exhaustion of reserves during 2007

To view information on longer term trends in opencast coal production, graphs by financial year to the end of March for England, Scotland and Wales for the period 1985 to 2007 are presented here:

- Figure 1. England: opencast coal production, 1985–2007
- Figure 2. Scotland: opencast coal production, 1985–2007
- Figure 3. Wales: opencast coal production, 1985–2007

**Note**: The data may not be totally comprehensive because not all planning authorities have made a return (11 MPAs yet to reply at 31st July, 2007 out of a total of 63). The tables will be updated if new information is received.

TABLE 1: GREAT BRITAIN: SALEABLE OPENCAST COAL PRODUCTION IN 2006–2007

	200	6	20	07
Mineral Planning Authority	Tonnes	Operational sites	Tonnes	Operational sites
Derbyshire	0	0	12 711	
Leicestershire	34 239	1	0	(
East Midlands Total	34 239	1	12 711	1
Shropshire	24 216	1	463	
West Midlands Total	24 216	1	463	1
Durham	82 523	1	142 752	
Newcastle upon Tyne	119 242	1	25 061	1
Northumberland	665 866	3	1 246 178	3
North East Total	867 631	5	1 413 991	5
Bolton	0	0	143 906	
St Helens	11 403	1	0	(
North West Total	11 403	1	143 906	1
- I	. ا	۰.	ء ا	
Barnsley	0	0	0	(
Calderdale	0	0	735	1
Kirklees	0	0	12 469	1
Leeds	0	0	0	0
Rotherham	28 898	1	0	(
Wakefield  Yorkshire & the Humber Total	0 <b>28 898</b>	0	34 934 <b>48 138</b>	1
TOTASTITE & THE HUMBER TOTAL	20 090	'1	40 130	
ENGLAND TOTAL	966 387	9	1 619 209	11
Carmarthenshire	32 117	1	23 524	
Merthyr Tydfil	02 117	<u>'</u> }	0	
Neath Port Talbot	822 191	5	665 790	5
Powys	402 765	1	370 359	
Wrexham	0	0		
WALES TOTAL	1 257 073	7	1 059 673	8
Dumfries and Galloway	Ī	I	829 366	1
Clackmannanshire	0	0	0	(
East Ayrshire	3 573 007	8	3 349 770	8
Falkirk	53 094	1	0	(
Fife	1 200 146	5	815 533	3
Midlothian	267 117	1	83 989	1
North Lanarkshire	0	1	0	(
South Lanarkshire	880 675	4	765 740	4
West Lothian	512 596	1	343 696	,
SCOTLAND TOTAL	6 486 635	21	6 188 094	18
ODEAT DRITAIN TOTAL	0 = 10 00 = 1	,_l	0.000.0==1	
GREAT BRITAIN TOTAL Source: The Coal Authority and Local	8 710 095	37	8 866 976	37

Source: The Coal Authority and Local Planning Authorities

TABLE 2: GREAT BRITAIN: PERMITTED RESERVES OF OPENCAST COAL REMAINING IN OPERATIONAL SITES AT 31ST DECEMBER 2006 AND 2007

	200	06	2007		
Mineral planning authority	Tonnage remaining	Number of sites	Tonnage remaining	Number of sites	
Durham	174 565	1	0		
Newcastle upon Tyne	66 742	1	0		
Northumberland	1 876 022	3	1 790 307		
North East Total	2 117 329	5	1 790 307		
Bolton	0	0	816 096		
North West Total	0	0	816 096		
Shropshire	320 760	1	320 297		
West Midlands	320 760	1	320 297		
Calderdale	8 700	1	7 965		
Kirklees	0	0	42 531		
Rotherham*	19 411	1	0		
Wakefield	0	0	187 327		
Yorkshire & the Humber Total	28 111	2	237 823		
ENGLAND TOTAL	2 466 200	8	3 164 523		
Bridgend	0**	1	0**		
Carmarthenshire	24 386	1	0		
Merthyr Tydfil	0	0	10 791 317		
Neath Port Talbot	3 587 406	5	1 163 590		
Powys	2 032 787	1	2 646 020		
WALES TOTAL	5 644 579	7	14 600 927		
Dumfries and Galloway	0	0	2 428 956		
East Ayrshire	11 080 490	7	8 331 681		
Fife	842 385	4	1 235 659		
Midlothian	37 155	1	400 270		
South Lanarkshire	8 631 218	4	8 299 166		
West Lothian	241 486	2	0		
SCOTLAND TOTAL	20 832 734	18	20 695 732	1	
GREAT BRITAIN TOTAL	28 943 513	33	38 461 182		

<sup>\*</sup> Includes sites in care & maintenance at end Dec 2007.

\*\* Reserve for Bridgend included in total for Neath Port Talbot as one site covers both MPAs.

Source: The Coal Authority and Local Planning Authorities

TABLE 3: GREAT BRITAIN: PERMITTED RESERVES OF OPENCAST COAL IN SITES NOT YET WORKING AT 31ST DECEMBER 2006 AND 2007

Minaral planning and auto	2006	2007 Reserves tonnes	
Mineral planning authority	Reserves tonnes		
Bolton	964 000	0	
Derbyshire	0	994 340	
Kirklees	55 000	0	
Leicestershire	725 000	725 000	
Northumberland		3 359 564	
ENGLAND TOTAL	1 744 000	5 078 904	
Merthyr Tydfil	10 800 000	0	
Neath Port Talbot	2 130 000	2 230 000	
WALES TOTAL	12 930 000	2 230 000	
Dumfries & Galloway	3 287 949	0	
East Ayrshire	496 527	920 000	
Falkirk	214 000	190 767	
Fife	25 000	2 000 000	
North Lanarkshire	no data	0	
Scottish Borders	0	450 000	
South Lanarkshire	4 720 000	5 470 000	
SCOTLAND TOTAL	8 246 949	9 030 767	
GREAT BRITAIN TOTAL	23 417 476	16 339 671	

Source: The Coal Authority and Local Planning Authorities

TABLE 4: GREAT BRITAIN: APPLICATIONS FOR OPENCAST COAL WHICH HAVE BEEN GRANTED PLANNING PERMISSION DURING 2007

Authority	Applications approved	Total hectares	Total reserves tonnes
Derbyshire	2	129.1	1 014 110
Northumberland	3	420.8	4 100 000
Wakefield	1	60	413 000
ENGLAND TOTAL	6	609.9	5 527 110
East Ayrshire	3	65.8	710 000
Fife	1	181	2 000 000
Midlothian	1	114.2	550 000
Scottish Borders	1	173	450 000
South Lanarkshire	1	386	570 000
SCOTLAND	7	920	4 280 000
Neath Port Talbot	1	18	100 000
WALES TOTAL	1	18	100 000
GREAT BRITAIN TOTAL	14	1 547.9	9 907 110

TABLE 5: GREAT BRITAIN: APPLICATIONS FOR OPENCAST COAL WHICH HAVE BEEN REFUSED PLANNING PERMISSION DURING 2007

Authority	Applications declined	Total hectares	Total reserves (tonnes)
ENGLAND TOTAL	0	0	0
Authority	Applications declined	Total hectares	Total reserves (tonnes)
WALES TOTAL	0	0	0
Authority	Applications declined	Total hectares	Total reserves (tonnes)
SCOTLAND TOTAL	0	0	0
		·	
GREAT BRITAIN TOTAL	0	0	0

TABLE 6: GREAT BRITAIN: DETAILS OF OPENCAST COAL SITES GRANTED PLANNING PERMISSION DURING 2007
ENGLAND

ENGLAND	INGLAND						
Authority	Site name	Site address	Application type		Granted hectares	EIA	Granted after appeal
Derbyshire	Lodge House	Smalley	New operation	1 000 000	122	Yes	Yes
Derbyshire	Oxcroft Stocking Ground	Shuttlewood Nr. Bolsover	New operation	14 110	7.1	No	No
Northumberland	Shotton	Cramlington	New operation	3 400 000	342	Yes	Yes
Northumberland	Delhi	Blagdon	Extension - Lateral and Vertical	350 000	9.8	No	No
Northumberland	Steadsburn	Widdrington	New operation	350 000	69	No	No
Wakefield	Former Sharlston Colliery	High St, New Sharlston	New operation	413 000	60	No	No

### WALES

Authority	Site name	Site address	Application type	Granted reserves	Granted hectares	EIA	Granted after appeal
Neath Port Talbot	Forest Quarry Open Cast	Aberpergwm Forest Glynneath	New operation	100 000	18	Yes	No

## SCOTLAND

Authority	Site name	Site address	Application type	Granted reserves	Granted hectares	EIA	Granted after appeal
East Ayrshire	Chalmerston North/ Pennyvenie	Off A713 Public Road by Dalmellington, KA6 7PN	Extension lateral	90 000	7.9	No	No
East Ayrshire	Grievehill OCCS	Pathhead Road, New Cumnock, KA18 4PW	Extension lateral	370 000	48	No	No
East Ayrshire	Spireslack/ Grasshill OCCS	Glenbuck by Muirkirk, KA18 3SB	Extension lateral	250 000	9.9	No	No
Fife	Muir Dean	Inverkeithing Rd, Crossgates	New operation	2 000 000	181	Yes	Yes
Midlothian	Shewington	Shewington, Rosewell, Midlothian	New operation	550 000	114.2	Yes	No
Scottish Borders	Auchencorth Moss	Deepsyke Forest, Penicuik	Extension lateral	450 000	173	Yes	Yes
South. Lanarkshire	Poniel OCS	by Douglas	New operation	570 000	386	Yes	Yes

# TABLE 7: GREAT BRITAIN: DETAILS OF OPENCAST COAL SITES REFUSED PLANNING PERMISSION DURING 2007

**ENGLAND- NONE** 

**WALES - NONE** 

**SCOTLAND- NONE** 

## TABLE 8: GREAT BRITAIN: OPENCAST COAL SITES CEASING OPERATIONS DUE TO EXHAUSTION OF RESERVES DURING 2007

#### **ENGLAND**

Authority	Site name	Site operator	Site address
Derbyshire	rbyshire Oxcroft stocking ground UK Coal		Shuttlewood Nr. Bolsover
Durham	Stony Heap		Brooms Lane, Iveston, Consett, Co. Durham DH8 7ST
Newcastle	Fox Covert Wood & Trinidad Plantation	H J Banks	Horton Grange Road, Dinnington

#### SCOTLAND

Authority	Site name	Site operator	Site address
Midlothian	Newbigging	I td	Newbigging Opencast site, Newbigging Hill, Near Penicuik, Midlothian

**WALES - NONE** 

TABLE 9: GREAT BRITAIN: NUMBER OF OPENCAST COAL SITES CEASING OPERATIONS DUE TO EXHAUSTION **OF RESERVES DURING 2007** 

ICOUNTRY	NUMBER OF OPENCAST SITES CLOSED DURING 2007
ENGLAND	3
SCOTLAND	1
WALES	0
GREAT BRITAIN	4

### **OPENCAST COAL PRODUCTION GRAPHS**

Figure 1. England: Opencast coal production, 1985 - 2007

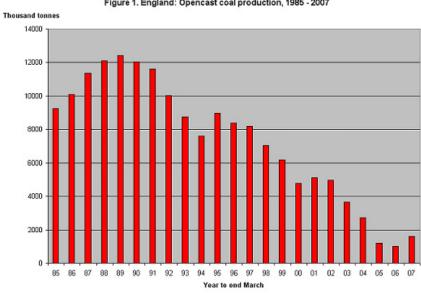


Figure 2. Scotland: Opencast coal production, 1985 - 2007

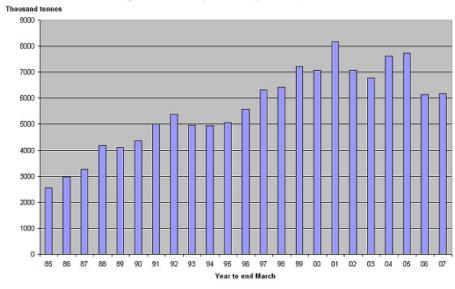
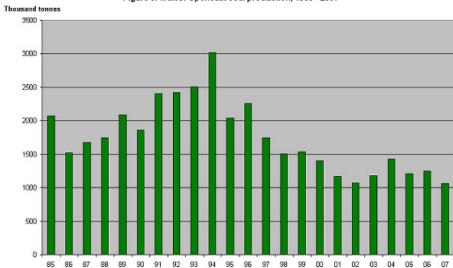


Figure 3. Wales: Opencast coal production, 1985 - 2007



Year to end March